APPLICATION FORM FOR A MODIFICATION TO THE DEFINITIVE MAP AND STATEMENT Wildlife and Countryside Act 1981

To:	Countryside Records, Oxfordshire County Council, County Hall, Oxford OX1 1ND		
I (i)		Howard Stevens	
of (ii)	•	52 the Chase London SW4 0NH	
•		or an Order under Section 53(2) of the Wildlife and Countryside Act 1981 Definitive Map and Statement for the area by (iii):-	
(a)	Adding from: to:	the bridleway that runs SP 23130 13994 (Upper Farm). SP 23324 14104 (The Croft)	
(b)	**	the bridleway that runs SP 23324 14104 (The Croft)	
	to:	SP 24495 15032 (Hill Barn) Via SP 24094 14712 and SP 24054 14902	
(c)	Adding from:	the bridleway that runs SP 24495 15032 (Hill Barn)	
	to:	SP 24742 15085 (Burford Stow Road A424)	
(d)	Adding from:	the bridleway that runs SP 24495 15032 (Hill Barn)	
	to:	SP 24603 14721 (Taynton Milton Road)	
(e)	Adding from:	the bridleway that runs SP 23531 14269	
	to:	SP 23480 15329	
(f)	Adding from:	the bridleway that runs SP 23455 14646	
	to:	SP 24047 14802	
(0)	Adding from:	the bridleway that runs SP 23480 15329 via SP 24057 15564	
	to:	SP 24534 15652 (Burford Stow Road A424)	
(h)	Adding from:	the bridleway that runs SP 23480 15329 via SP 23764 15699	
	to:	SP 24416 16004 (Burford Stow Road A424)	
(i)	Adding from:	the bridleway that runs SP 23764 15699 (Crow's Castle)	
	to:	SP 23309 16543 (Claude Duval Way d'Arcy Dalton)	
and shown on the map annexed hereto			
The a	ıpproxim	ate width of the route is 15 feet	

FORM A

I attach copies of the following documentary evidence (including statements of witnesses) in support of this application: - (Please list documents and continue on a separate sheet if necessary)

Inland Revenue Valuation Records 1910	Stars 5/5	
Historic Maps and Ordinance Survey Data	Stars 4/4	
Historical Book Accounts of Burford Masons	Stars 1/1	
Fairey 1961 Aerial survey of Oxfordshire.	Stars 1/1	
Boundary Remark Book of Upton	Stars 1/5	
	Historic Maps and Ordinance Survey Data Historical Book Accounts of Burford Masons Fairey 1961 Aerial survey of Oxfordshire.	

DISCLOSURE OF PERSONAL INFORMATION: Personal data is held in accordance with the Data Protection Act 1998 and the General Data Protection Regulation and as described in the Council's Privacy Notice for Public Rights of Way, Commons and Town & Village Greens which is available on the Council's website. This application form and the details contained therein will be considered by Oxfordshire County Council as part of its statutory duty to establish whether a right of way exists and will be disseminated widely for these purposes and made available to the public.



Date:14th November 2020.

Signed:

^{*}Delete as appropriate

NOTES FOR GUIDANCE

TO THE APPLICANT

Schedule 14 of the Wildlife and Countryside Act 1981 sets out the procedure whereby applications may be made to the surveying authority (Oxfordshire County Council) for a modification to the Definitive Map and Statement of rights of way. A number of forms are involved, and it is important that you comply with the guidelines included to avoid invalidating the application.

APPLICATION FORM - FORM A

This form describes the modification that is being sought. You should read through the options and chose the most appropriate. Definitions of the types of right of way are given below. If (b) describes your proposed modification for example, you should cross through the other options and then complete (b) in full. An example is given below: -

(b) Adding the footpath / bridleway / restricted byway/ byway open to all traffic

that runs

Mill Lane (SP 2345 6789) from: to: Church Lane (SP 2376 6745)

Definitions

Footpath A highway over which the public have a right on foot only, other than

such a highway at the side of a public road.

A highway over which the public have a right of way on foot and a **Bridleway**

right of way on horseback or leading a horse, with or without a right

to drive animals of any description along the highway.

Restricted A highway over which the public have a right of way on foot, on Byway

horseback or leading a horse and for vehicles other than

mechanically propelled vehicles.

A highway over which the public have a right of way for vehicular Byway

Open to and all other kinds of traffic, but which is used mainly for the purpose all Traffic

for which footpaths and bridleways are so used.

Map

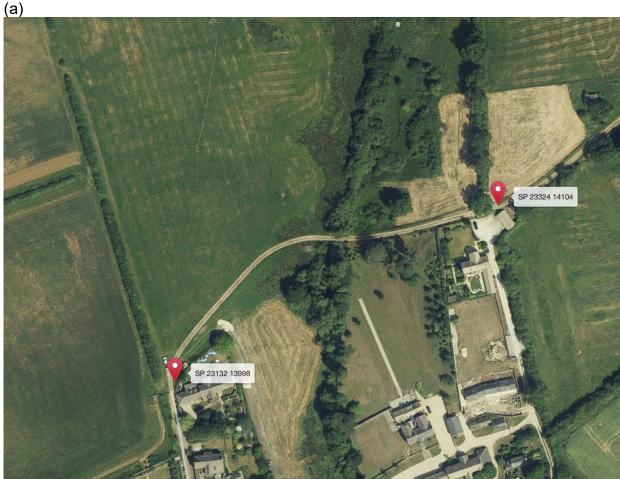
One of the most important requirements of this form is for a map with the route of the application marked clearly and precisely. The scale of the map should be not less than 1:25,000, although you are strongly advised to use a larger scale such as 1:10,000 or, ideally, 1:2,500. If you are submitting more than one application a separate map is required for each route.

Documentary Evidence

An application should be accompanied by **copies** of any documentary evidence (including statements of witnesses) that the applicant wishes to adduce in support of the application. Copies of documents should include certified photocopies (colour photocopies where the originals are coloured or the detail is unclear) or photographs. Exemption will be made where photocopying or photography is prohibited by the document custodian, but this should be confirmed in writing. The documents submitted in evidence should be listed, together with their sources and reference, on **FORM F**.

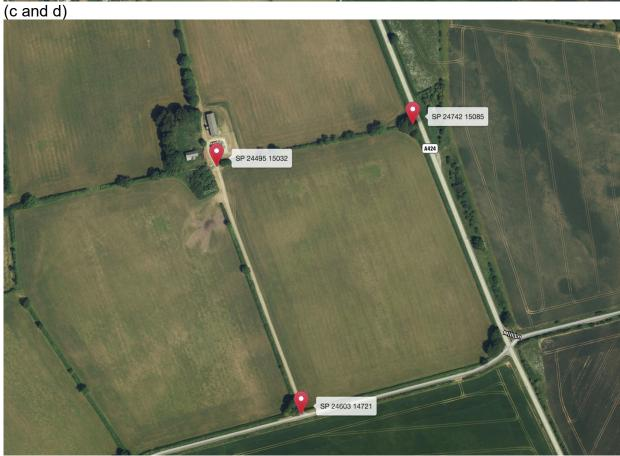
3. DETERMINATION OF APPLICATION

If the Council has not determined the application within 12 months of receipt of **FORM A** the applicant may refer the matter to the Secretary of State who, after consulting the Council, may direct the Council to determine the application within a specified period. Appeal may also be made to the Secretary of State and the Council within 28 days if the latter determines not to make an Order.

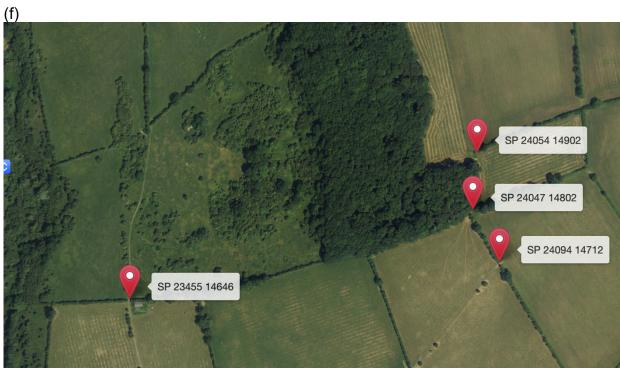


(b)













Map overview of OS Grid points

